



3.

1. FASCINATING KOTOR BAY AND ST. ANDRIJA FORTRESS

OVERVIEW

We will start our tour with a scenic drive through old cities and villages of Bokokotorski Bay, until we reach the starting point. The hike starts from a village above Risan, with an easy climb towards an old Austro-Hungarian road dating from 1880. The path weaves through forests, and continues on the edge of the bay with absolutely stunning views and old villages where the life still goes on for few inhabitants. The hiking trail offers impressive views of Bokokotorski Bay all the way to reach the St. Andrija fortress at 743 meters above sea level. We will stop to enjoy the view and eat our lunch at the fortress and start our descent towards Perast. The descent zigzags steeply along an old horse path to the picturesque town of Perast with amazing views of the islands of St. George and Our Lady of the Rocks. We will finish our tour in Perast and go back to the hotel.

Length:	11.3 km
Total Ascent:	434 M
Total Descent:	1011 M
Max Elevation:	743 m
Tour length:	6h – 7h
Difficulty:	Moderate
	Total Ascent: Total Descent: Max Elevation: Tour length:


INCLUDED: ALL TRANSFERS, LICENSED GUIDE, LUNCH BOX, 2L WATER NOT INCLUDED: PERSONAL EXPENSES, GRATUITIES FOR THE GUIDE PRICE UPON REQUEST I +38267885751 I +38267032340

HIGHLIGHTS

- Admire the spectacular view throughout the whole hiking trail – see the glorious Bokokotorski Bay from high above
- Get a different perspective on Risan and Perast, the most beautiful little towns in Montenegro
- Appreciate stunning views of Risan bay, enjoy the views of islands across Perast, the entrance of the bay – Verige strait and Mount Vrmac
- Hike along the old 1880's Austro-Hungarian path
- See the remainings of an old Austro-Hungarian fortress above Perast, St. Andrija (743 m above sea level)
- Understand the history of Bokokotorski bay from a local perspective, hear the legends, true stories and facts
- Indulge in beautiful nature and breathe fresh air
- Take incredible photos of panoramic scenes along the trail
- See the incredibly diverse flora and fauna
- Enjoy a personalized experience











WWW.CAELITRAVEL.COM

2. THE TOP OF BOKA BAY MAJESTIC PESTINGRAD

OVERVIEW

The tour starts in front of your hotel where we will pick you up. We will drive along the scenic Bokokotorski Bay, leaving behind beautiful villages and old towns. We will drive through 25 serpentines, a famous Kotor road with breathtaking views on every corner, a truly unique experience in this part of Europe. We will have several photo stops along the way. We will start the hike in Njegusi, we will need 30–45 mins towards the sightseeing spot at 998 m. We will give you introduction to this beautiful place, explain the legend of fairy Alkima that resides here, the origins of Bokokotorski bay and Montenegro itself. After we have seen and admired the best view on Bokokotorski Bay and possibly in the world, we will hike back to Njegusi and visit a traditional house where ham is prepared. We will also go to one of the best restaurants in the area and try homemade products. After this, we will drive back to hotel.


99	Length:	1.5 km
7	Total Ascent:	74 m
Ð	Total Descent:	100 M
	Max Elevation:	1098 m
0	Tour length:	6h – 7h
¥.	Difficulty:	Easy

INCLUDED: ALL TRANSFERS, LICENSED GUIDE, LUNCH BOX, 2L WATER NOT INCLUDED: PERSONAL EXPENSES, GRATUITIES FOR THE GUIDE PRICE UPON REQUEST I +38267885751 I +38267032340

HIGHLIGHTS


- Admire the famous Kotor serpentine road
- Visit old Montenegro territory, village Njegusi where 7 rulers from dynasty Petrovic Njegos were born
- Appreciate stunning views on Bokokotorski bay from Pestingrad, the best view in Montenegro
- Understand the history, hear the legends, true stories and facts
- Indulge in scenic nature and breathe fresh air
- Take incredible photos of panoramic scenes along the trail
- Visit the family that produces Njeguski proschiutto
- Try traditional Montenegrin products, Njeguski proschiutto and Njeguski cheese in a stunning restaurant, try homemade wine or medovaca
- Enjoy a personalized experience

Please note: If you are afraid of heights this tour is not for you. There is a part of the trail that can be accessed only by using the rope.













3. VRMACHIKE AND 1860. FORTRESS STLUB

OVERVIEW

We will start our tour with a scenic drive through the picturesque villages of Bokokotorski Bay, until we reach fort Vrmac, our starting point. This tour gives you magnificent views of both sides of the bay – Tivat and Kotor bay. You will see Kotor with its ancient walls, from the completely unique perspective. The hike along the ridge of Mount Vrmac goes through pine forests and numerous Austro-hungarian fortification remains. Our highest peak will be St. Ilija Fortress (765m above sea level) built in 1860. Here you will have 360 degree views on whole bay. We will have our lunch break here and make amazing photos. We will end our tour in a traditional village of Gornja Lastva, part of Tivat's cultural heritage. Transfer will wait for us in Gornja Lastva and we`ll go back to the hotel.

- **♀** Length: 11.4 km
- ✤ Total Ascent: 285 m
- 🕘 Total Descent: 465 m
- ▲ Max Elevation: 765 m
- Tour length: 6h 7h
- **i**Difficulty:Moderate

INCLUDED: ALL TRANSFERS, LICENSED GUIDE, LUNCH BOX, 2L WATER NOT INCLUDED: PERSONAL EXPENSES, GRATUITIES FOR THE GUIDE PRICE UPON REQUEST I +38267885751 I +38267032340

*THERE IS A POSSIBILITY OF ENDING THE TOUR IN STOLIV (MODERATE DIFFICULTY), PLEASE ASK US IF YOU WOULD PREFER THIS OPTION.

HIGHLIGHTS

- Admire the view of the entire Bokokotorski Bay from the peaks of Vrmac mountain
- Get a different perspective on Tivat, admire the Kotor with its ancient walls from afar, see Prcanj, Dobrota, Donji Orahovac villages from above
- Appreciate stunning views on Lovcen mountain, Pestingrad, Djerinski peak, Orjen
- Walk through intense Dalmatian pine forest
- See an old Austro-Hungarian fortress , St. Ilija (765 m above sea level)
- *Experience the traditional Mediterranean settlement of Gornja Lastva*
- Understand the history of Bokokotorski bay from a local perspective, hear the legends, true stories and facts
- Indulge in beautiful nature, breathe fresh air and see beautiful flora along the way
- Take incredible photos of panoramic scenes along the trail
- Enjoy a personalized experience











OVERVIEW

The tour starts in front of your hotel where we will pick you up. We will drive along the scenic Boka Bay, leaving behind beautiful villages and old towns. We will start our ascent towards old Montenegro – Njegusi village, through famous Kotor serpentine road with breathtaking views on every corner. We will pass through 25 serpentines – the drive is a truly unique experience in this part of Europe. We will have several photo stops along the way. We will start our hike in Njegusi. We will pass through diverse terrains while hiking, passing through 70 switchbacks on the old Montenegrin path, forests, passing by Skaljari old abandoned village above Kotor, St. Giovanni Fortress in Kotor and finish the tour on a stairway ending directly in the center of Kotor. Be prepared to hear amazing stories and look at incredible sceneries.

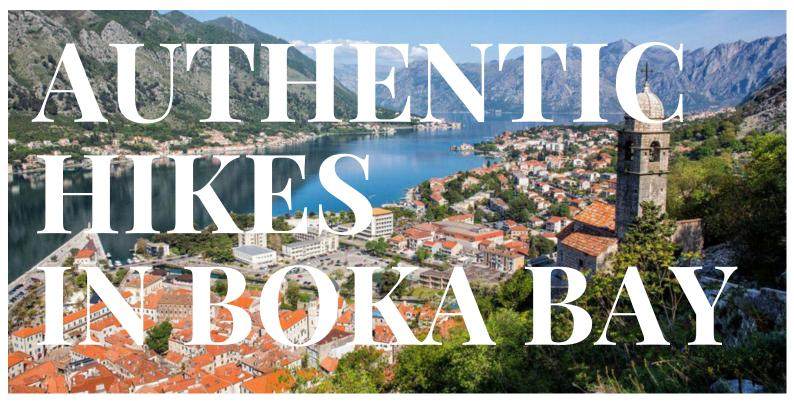
<u> </u>	Length:	6.4 km
7	Total Ascent:	o m
4	Total Descent:	940 m
	Max Elevation:	940 m
0	Tour length:	7h - 8h
¥.	Difficulty:	Moderate

INCLUDED: ALL TRANSFERS, LICENSED GUIDE, LUNCH BOX, 2L WATER NOT INCLUDED: PERSONAL EXPENSES, GRATUITIES FOR THE GUIDE PRICE UPON REQUEST I +38267885751 I +38267032340

HIGHLIGHTS

- Admire the famous Kotor serpentine road
- Enjoy the views of the entire Bokokotorski Bay, take breathtaking photos
- Walk along old Montenegrin zig-zag road (more than 70 U-turns) that was the only connection for centuries between the mountains and the coast
- Appreciate stunning views of Lovcen mountain, Pestingrad, Djerinski peak, Orjen See old churches of Boka Bay
- Understand the history of Bokokotorski bay from a local perspective, hear the legends, true stories and facts
- Explore the old deserted village Spiljari with an interesting church St. John and the Venetian fortress San Giovanni
- Indulge in beautiful nature, breathe fresh air and see beautiful flora along the way
- Enjoy a personalized experience with a professional, licensed guide





PLEASE NOTE:

- The tours are suitable for people of all ages, including families with teenage children
- During the summer months it is best to start early in the morning
- Please be aware that there may be traffic in the peak season.
- Minimum participants 2, maximum participants 8 per guide (single supplement + 50%)

WHAT TO BRING:

- Suitable footwear (comfortable strong sneakers, hiking boots)
- Walking sticks (optional)
- Larger backpack
- Comfortable clothes, additional t-shirt
- Rain/Wind jacket
- Sunscreen, sunglasses, hat, camera





+38267885751 (Whatsapp, Viber, We Chat) +38267032340 (Whatsapp, Viber) info@caelitravel.com WWW.caelitravel.com